

CABINET

Tuesday, 2 May 2017 at 5.30 p.m. C1, 1st Floor, Town Hall, Mulberry Place, 5 Clove Crescent, London, E14 2BG

SUPPLEMENTAL AGENDA

LARGE SCALE APPENDICES

The meeting is open to the public to attend.

Contact for further enquiries:	Scan this code
Matthew Mannion, Democratic Services,	for an
1st Floor, Town Hall, Mulberry Place, 5 Clove Crescent, London, E14 2BG	electronic
Tel: 020 7364 4651	agenda:
E-mail: matthew.mannion@towerhamlets.gov.uk	
Web:http://www.towerhamlets.gov.uk	14762

For further information including the Membership of this body and public information, see the main agenda.

		PAGE NUMBER(S)	WARD(S) AFFECTED
5 .2	Indoor Sports Facilities Strategy 2017 - 2027	1 - 10	All Wards
5 .4	Approval of S106 Funding to Cycle and Pedestrian Improvement Project 2017	11 - 12	All Wards

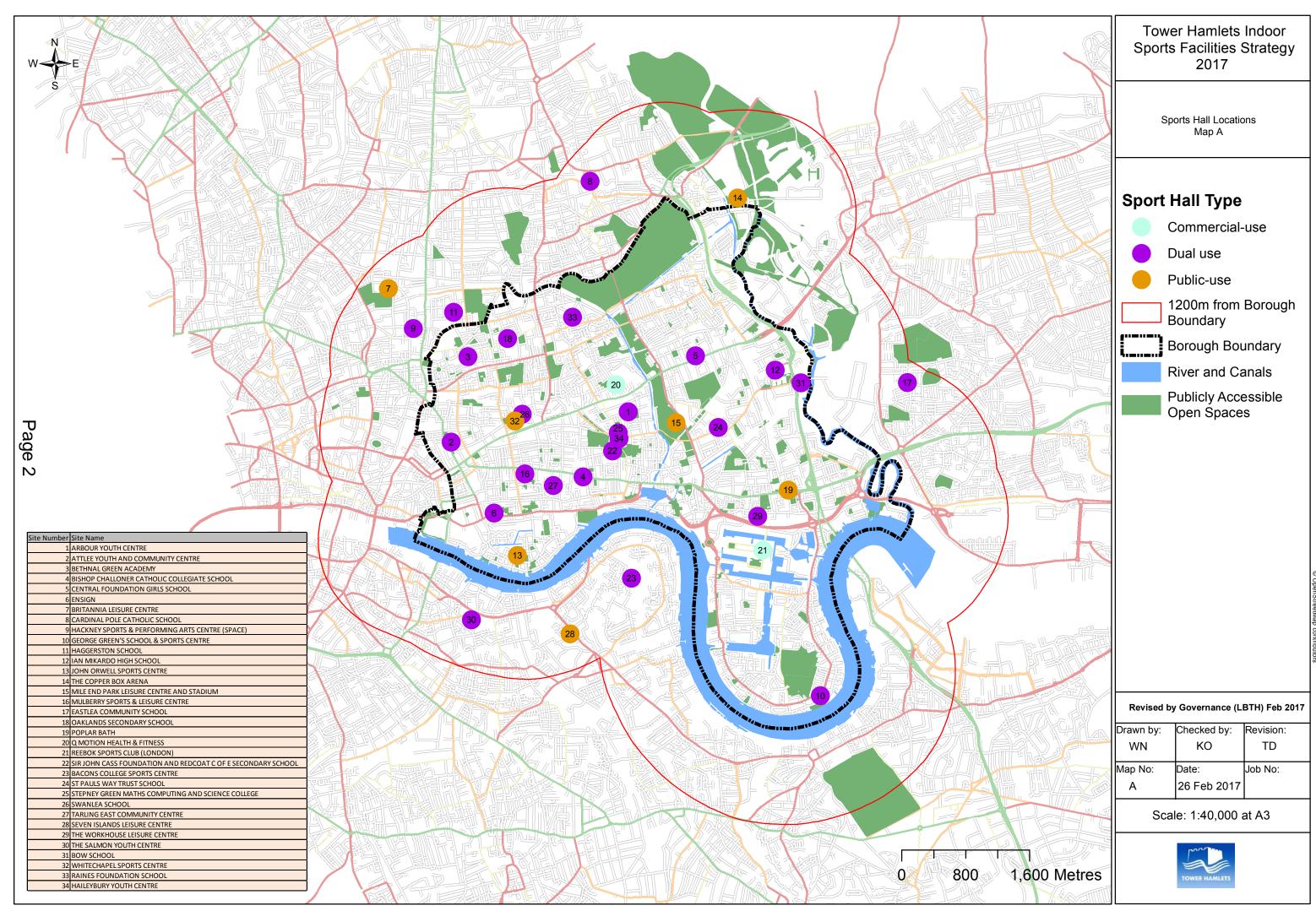
Appendix Four

Indoor Sports Facilities Strategy Maps

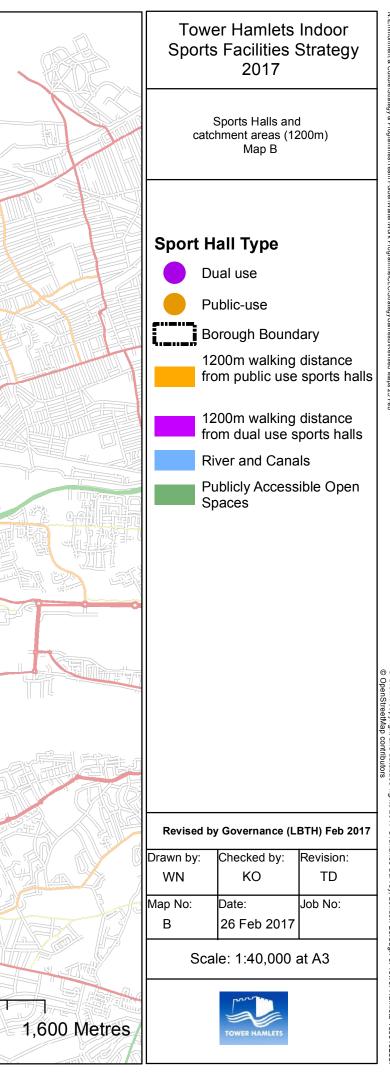
Мар А	Sports Hall Locations
Мар В	Sports Hall Locations with Catchment Area (1200m)
Мар С	Swimming Pool Locations
Map D	Swimming Pool Locations with Catchment Area (1200m)
Map E	Gym Locations
Map F	Gym Locations with Catchment Area (1200m)
Map G	Publicly Accessible Facilities
Мар Н	Publicly Accessible Facilities with Public Transport Access Levels
Map I	1 x 30 Participation Levels

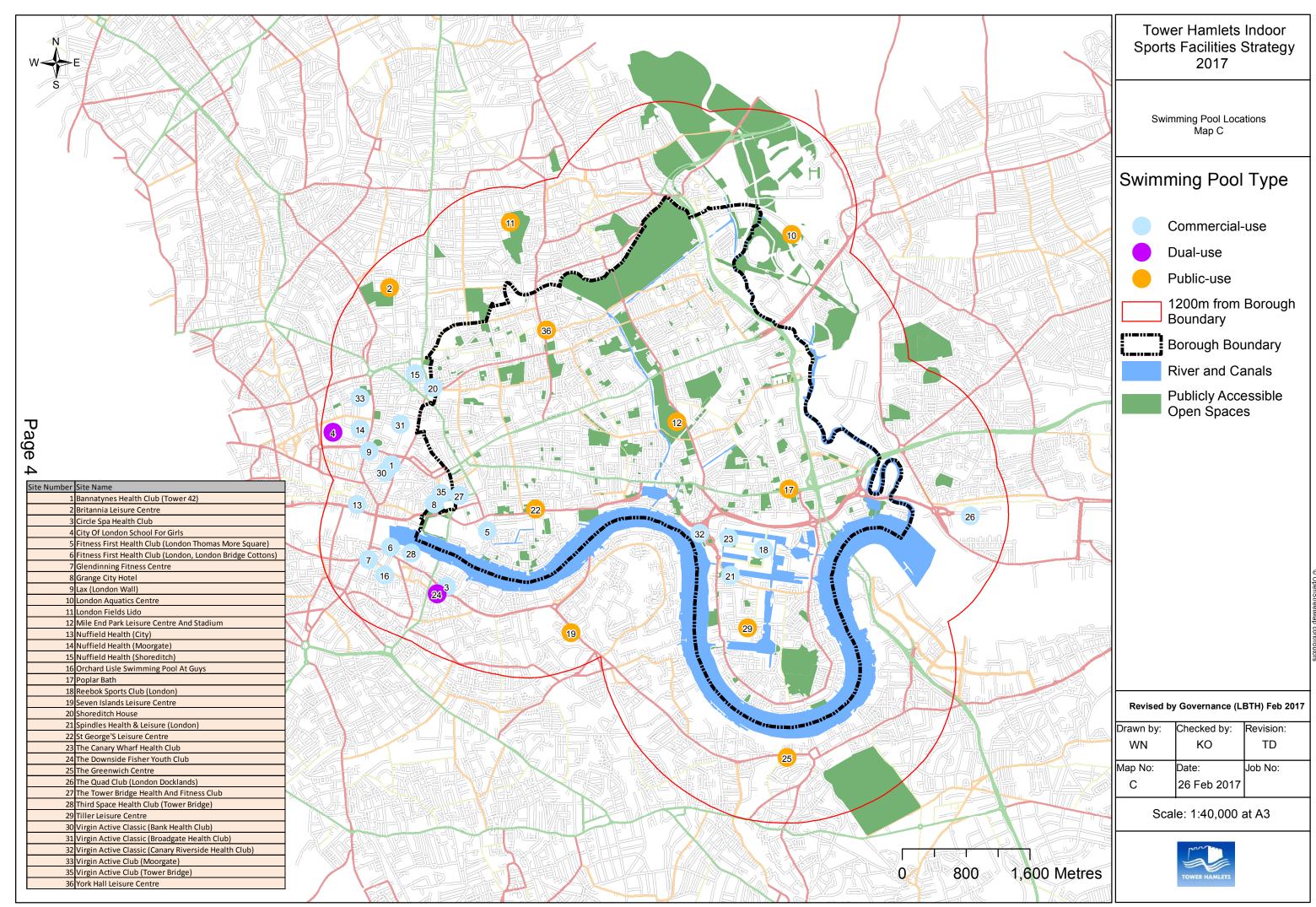


Agenda Item 5.2

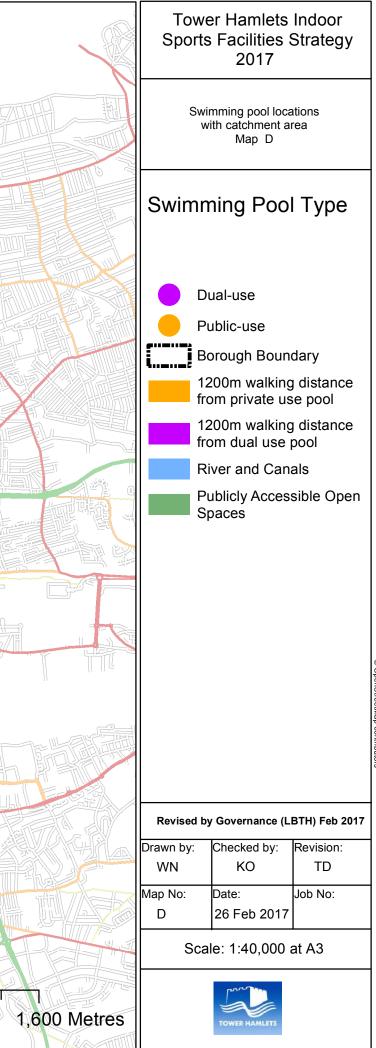


Ś			
		5	
	32 ²⁶		
Page 3		22	
Site Numbe Site Name 1 ARBOUR YOUTH CENTRE 2 ATTLEE YOUTH AND COMMUNITY CENTRE 3 BETHNAL GREEN ACADEMY 4 BISHOP CHALLONER CATHOLIC COLLEGIATE SCHOOL 5 CENTRAL FOUNDATION GIRLS SCHOOL 6 ENSIGN	13 13		
7 BRITANNIA LEISURE CENTRE 8 CARDINAL POLE CATHOLIC SCHOOL 9 HACKNEY SPORTS & PERFORMING ARTS CENTRE (SPACE) 10 GEORGE GREEN'S SCHOOL & SPORTS CENTRE 11 HAGGERSTON SCHOOL 12 IAN MIKARDO HIGH SCHOOL 13 JOHN ORWELL SPORTS CENTRE	30 28		
14 THE COPPER BOX ARENA 15 MILE END PARK LEISURE CENTRE AND STADIUM 16 MULBERRY SPORTS & LEISURE CENTRE 17 EASTLEA COMMUNITY SCHOOL 18 OAKLANDS SECONDARY SCHOOL 19 POPLAR BATH 22 SIR JOHN CASS FOUNDATION AND REDCOAT C OF E SECONDARY SCHOOL			
23 BACONS COLLEGE SPORTS CENTRE 24 ST PAULS WAY TRUST SCHOOL 25 STEPNEY GREEN MATHS COMPUTING AND SCIENCE COLLEGE 26 SWANLEA SCHOOL 27 TARLING EAST COMMUNITY CENTRE 28 SEVEN ISLANDS LEISURE CENTRE			
29 THE WORKHOUSE LEISURE CENTRE 30 THE SALMON YOUTH CENTRE 31 BOW SCHOOL 32 WHITECHAPEL SPORTS CENTRE 33 RAINES FOUNDATION SCHOOL 34 HAILEYBURY YOUTH CENTRE			0 800

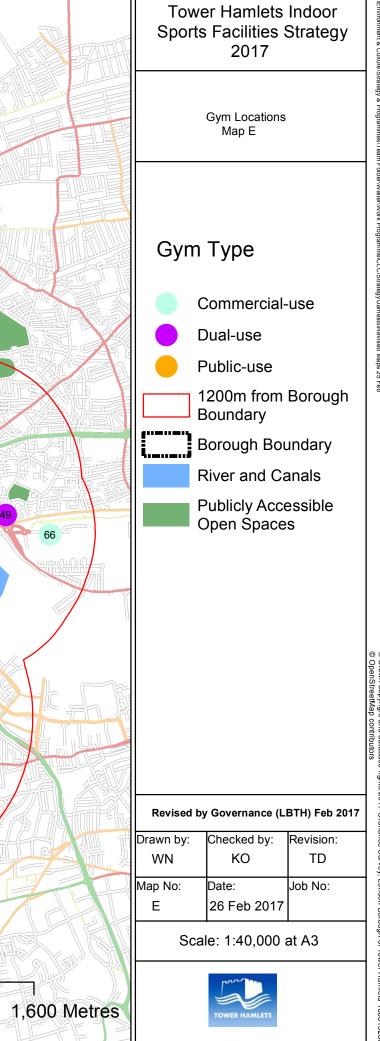


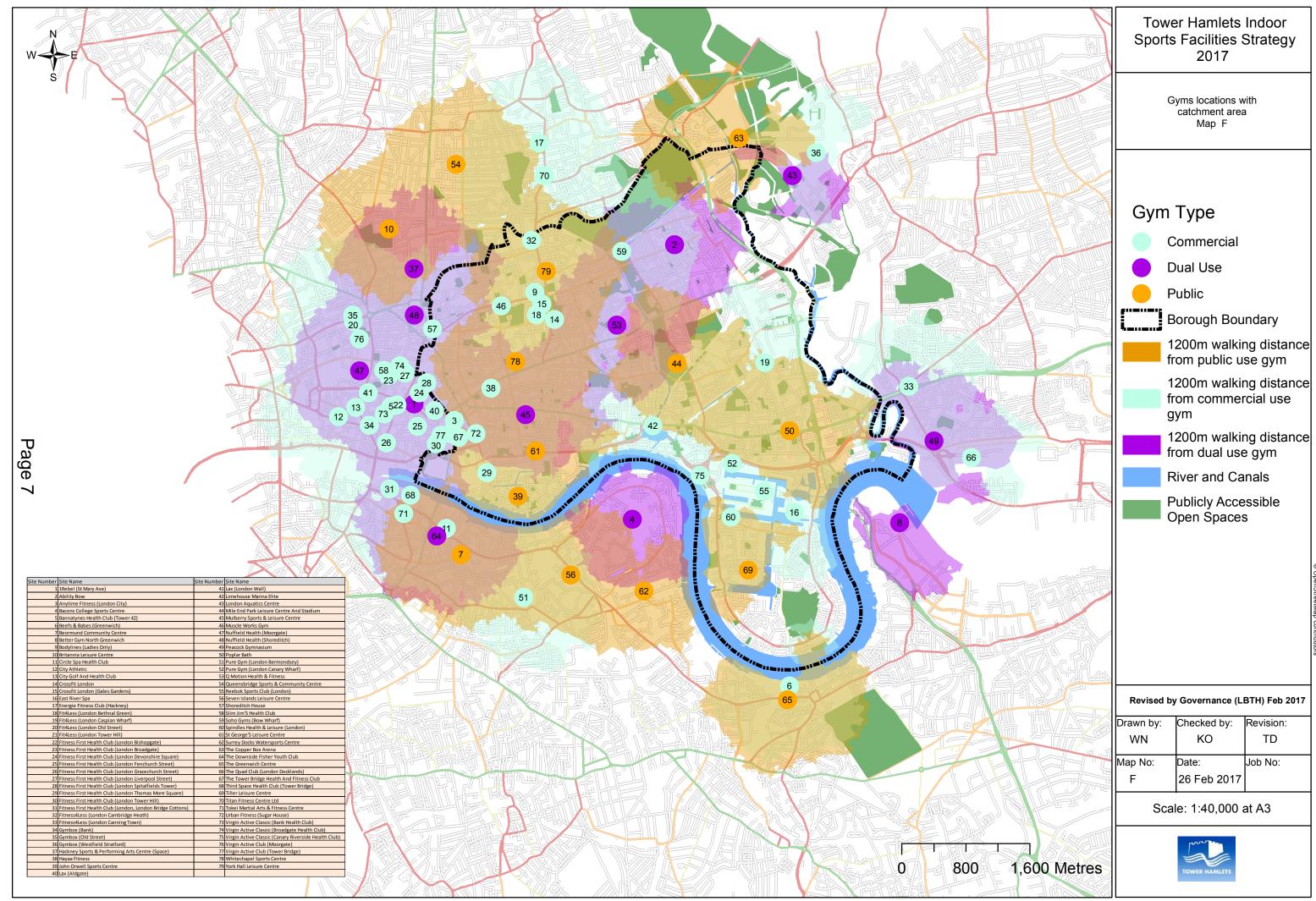


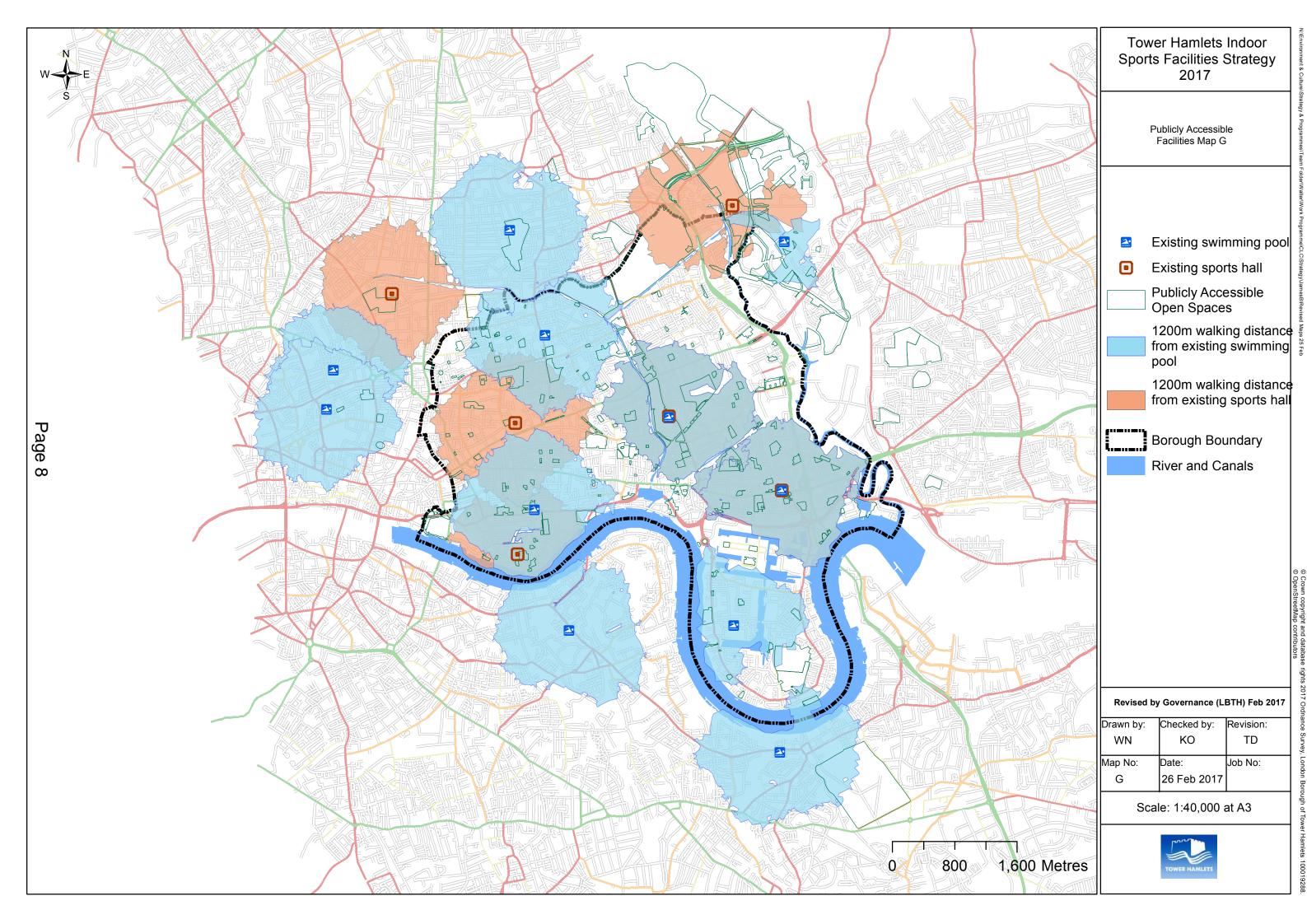
Site Number Site Name	
2 Britannia Leisure Centre	
4 City Of London School For Girls 10 London Aquatics Centre	
11 London Fields Lido	
12 Mile End Park Leisure Centre And Stadium	25
17 Poplar Bath	A BEELEN
19 Seven Islands Leisure Centre	
22 St George'S Leisure Centre	
24 The Downside Fisher Youth Club	
25 The Greenwich Centre	
29 Tiller Leisure Centre	
36 York Hall Leisure Centre	008 800

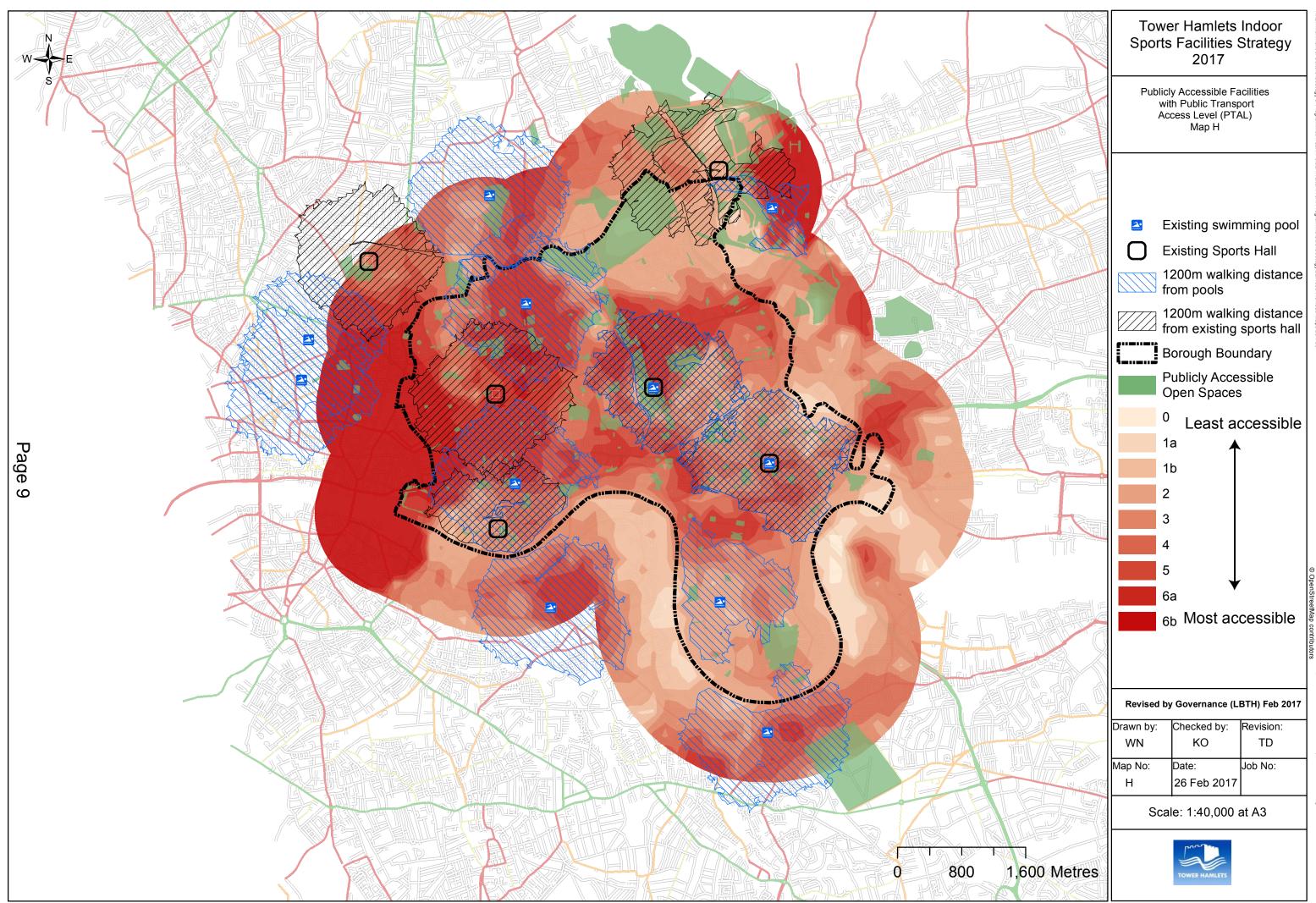


Page 6			$\left \begin{array}{c} \\ \\ \\ \\ \\ \\ \\ \\ \\ \\ \\ \\ \\ \\ \\ \\ \\ \\ \\$
	Intervention Site Name 1 Rebel (St Mary Axe) Ability Bow 3 Anytime Fitness (London City) 4 Bacons College Sports Centre 5 Bannatynes Health Club (Tower 42) 6 Beefs & Babes (Greenwich) 7 Beormund Community Centre 8 Better Gym North Greenwich 9 Bodylines (Ladies Only) 10 Britannia Leisure Centre 11 Circle Spa Health Club 12 City Athletic 13 City Golf And Health Club 14 Crossfit London 15 Crossfit London (Gales Gardens) 16 East River Spa 17 Energie Fitness Club (Hackney) 18 Fit4Less (London Caspian Wharf) 20 Fit4Less (London Caspian Wharf) 20 Fit4Less (London Caspian Wharf) 21 Fitness First Health Club (London Broadgate) 22 Fitness First Health Club (London Broadgate) 23 Fitness First Health Club (London Broadgate) 24 Fitness First Health Club (London Fracehurch Street) 25 Fitness First Health Club (London Tower Hill) 31 Fitness First Health Club (London Tower Square) 25 Fitness First Health Club (London Fracehurch Street) 26 Fitness First Health Club (London Tower Sq	Site Number Site Name 41 Lax (London Wall) 42 Limehouse Marina Elite 43 London Aquatics Centre 44 Mile End Park Leisure Centre And Stadium 45 Mulberry Sports & Leisure Centre 46 Muscle Works Gym 47 Nuffield Health (Moorgate) 48 Nuffield Health (Shoreditch) 49 Peacock Gymnasium 50 Poplar Bath 51 Pure Gym (London Bermondsey) 52 Pure Gym (London Canary Wharf) 53 Q Motion Health & Fitness 54 Queensbridge Sports & Community Centre 55 Reebok Sports Club (London) 56 Seven Islands Leisure Centre 57 Shoreditch House 58 Silm Jim'S Health Club 59 Soho Gyms (Bow Wharf) 60 Spindles Health & Leisure (London) 61 Ste Gorge'S Leisure Centre 62 Surrey Docks Watersports Centre 63 The Copper Box Arena 64 The Downside Fisher Youth Club	









Environment & Culture/Strategy & Programmes/Team Folder/Walten/Work Programme/CEC/Strategy/JamesBiRevised Maps 25 Fr

win copyright and database rights 2017 Ordnance Survey, London Borough of Tower Hamlets 100019:

The sports participation indicator measures the percentage of people (age 16+) participating in at least 30 minutes of sport at moderate intensity at least once a week. This includes all recreational cycling. It does not include recreational walking but includes more intense/strenuous walking activities such as power walking, hill trekking, cliff walking and gorge walking. Please note this data was updated in October 2015.

Page 10

MSOA participation estimates are based on modelled estimates of participation. Modelled estimates combine survey data from Active People with other data sources that are available at the area level (for example, health indicators, socioeconomic status etc).

Middle Super Output areas (MSOA's) are a geography for the collection and publication of small area statistics. MSOA's have a minimum population of 5,000; and a mean population of 7,200.

Tower Hamlets Indoor Sports Facilities Strategy 2017

Publicly Accessible Facilities and Participation Levels. Map I

[____



Existing swimming pool

Borough Boundary

Existing sports hall



1200m walking distance from existing swimming pool

1200m walking distance from existing sports hall



Publicly Accessible Open Spaces

Estimates of % of people participating in at least 1x30 mins of sport per week



20.6% - 33.0% (low)

33.1% - 37.0% (lowmiddle)



37.1% - 40.8% (middlehigh)

40.9% - 57.8% (high)

The participation estimate ranges above are aligned with the Sport England national quartile classification.

* Quartile classification: Each class contains an equal number of records. With four classes each contains roughly 25% of all records.

Revised by Governance (LBTH) Feb 2017

Drawn by:	Checked by:	Revision:
WN	KO	TD
Map No:	Date:	Job No:
I	26 Feb 2017	

Scale: 1:40,000 at A3





1,600 Metres

800

Applications &		Amount to I		Project Name /	Commonte / Additional Ormanica internet	Project Start Date / Projec	t	Baseline Spe	Delivery 2014/2015	2015/16 2016/2017 2017/2018 2019/2020 02 03 04 01 02 03 04 04 04 04 03 04 03 04 03 04 03 04 04 03 03 04 03 03 04 04 03 03 03 04 03
AddressPurpose of Funding/12/01133 153-Highway safety measures/ CommercialImage: Commercial	Amount Secur £5,000	ed Received Received Received	,	Project Manager A13 Safety Scheme	The contribution from PA/12/01829 will also be used towards delivery of the A13 scheme.	Completion 2017/2018	Project Outputs Delivery of improved pedestrian routes along A13,	Milestone Contribution paid to £5,000.00	DateQ3Sep-17	Q2 Q3 Q4 Q1 Q2 Q3 Q4 Q1 Q2 Q3 (1) <t< th=""></t<>
				Scheme	towards delivery of the ATS scheme.		safer crossings, new median strip to facilitate safer	Site survey, detailed, design, consultation &		Image: A state of the state
							informal crossing, and traffic calming along A13.	site supervision		
								Works implementation & materials		
								Project Management		Image: Second state Image: Second state<
	600.004.00	004 470 47	£24,170.47		Otresses and /or lighting improvements in area of	2047/2040		Fees		
1/01971 154- streetscene Hackney Rd	£23,281.00	£24,170.47	£24,170.47		Streetscene and/or lighting improvements in area of Diss Street	2017/2018	improvements in area of Diss		Jun-17	£3,000.00
								site supervisionWorks implementation& materials	Sep-17	£18,170.47
								Project Management £3,000.00	Sep-17	Image: Constraint of the state of
12/02131 Public Realm in general localit	lity £8,946.00	£8,946.00	£8,946.00	Stepney Cycle to	Cycle to School scheme was developed by		On Harford Street:	Site survey, detailed,		Image: Second state Image: Second state<
/12/02131Public Realm in general localitnd adj to Repton				School Partnership -	SUSTRANS with local schools in the Stepney area including Cayley school. Outline proposal has been		 extend the existing speed table Footway kerb- 	design, consultation & site supervision		
				Harford Street and junction w Ben Johnson Rd	developed to improve access to the school and traffic management in the area. This will be added to PA/03/01277 and project code 510017		build out to increase the footway 'waiting area' at the zebra crossing			
								Works implementation £8,946.00 & materials	Sep-17	£8,946.00
				_				Project Management		Image: Section of the section of th
/05/01727 Highways contribution (S10 c	of £50,000.00	£50,000.00	£50,000.00	Lighting	Essential Lighting improvements on Palmers Road	2017/2018	Lighting improvements on	FeesSite survey, detailed,£6,000.00	Jun-17	Image: Second se
Ittons Wharf, S106)					where inadequate street lighting is available for lighting the footway from Roman Road to the		Palmers Road	design, consultation & site supervision		
					development. This work will bring the street up to Borough Standard with Led white lighting at					
					appropriate intervais.					
								Works implementation 040,000,00	Son 17	£6,000.00 £6,000.00 £40,000.000.000.00 £40,000.000.000.000.000.0000000000000000
								& materials	Sep-17	
								Project Management £4,000.00 Fees	Sep-17	£4,000.00
2/01829 640 Public realm improvements mercial Road	£69,187.00	£69,187.00	£69,187.00	A13 Safety Scheme	The contribution from PA/12/01133 will be used towards delivery of the A13 project.	2017/2018	Delivery of improved pedestrian routes along A13	Contribution paid to £69,187.00 TFL	Sep-17	Image: Constraint of the state of
					· · · · · · · ·		safer crossings, new median strip to facilitate safer			
							informal crossing, and traffic calming along A13.			
0/01734 Bow Cycle Strategy	£90,947.17	£90,947.17	£90 947 17	Cycle Strategy	Improvements to Poplar Cycle routes	2017/2018	Improvements to Poplar	Site survey, detailed, £13,000,00	Mar-18	Image: Selection of the se
0/01734 Bow Cycle Strategy rprise Park	200,047.17	200,047.17	200,047.17	delivery		2017/2010	Cycle routes in line with the Cycle Strategy 2016	design, consultation & site supervision		
								Works implementation £68,947.17 & materials	Jun-18	$ \begin{array}{c c c c c c c c c c c c c c c c c c c $
								Project Management £9,000.00 Fees	Jun-18	
3/00218 As specified ate Place	£241,100.00	£241,100.00	£241,100.00	Aldgate Place Project	in the first instance towards any of the following public realm improvements at (a) to (c) below: Goulston	2018/2019	Goulston Street - enhanced food market and shop spill	Site survey, detailed, £50,000.00 design, consultation &	Jun-18	
					Street - enhanced food market and shop spill out. (b) old castle street - pedestrian priority zone to promote		out; old castle street -	site supervisionWorks implementation£181,100.00	Dec-18	Image: Second state Image: Second state E50,000.00 Image: Second state Image: Second state Image: Second state Image: Second state Image: Second state Image: Second state Image: Second state Image: Second state Image: Second state Image: Second state Image: Second state Image: Second state Image: Second state Image: Second state Image: Second state Image: Second state Image: Second state Image: Second state Image: Second state Image: Second state Image: Second state Image: Second state Image: Second state Image: Second state Image: Second state Image: Second state Image: Second state Image: Second state Image: Second state Image: Second state Image: Second state Image: Second state Image: Second state Image: Second state Image: Second state Image: Second state Image: Second state Image: Second state Image: Second state Image: Second state Image: Second state Image: Second state Image: Second state Image: Second state Image: Second state Image: Second state Image
					presence of women's library and remove clutter to provide an unhindered pedestrian route. (c) Gunthorpe street - environmental improvements:			& materials Project Management £10,000.00	Sep-18	£90,000.00 £91,100.00
					reveal Gunthorpes streets concealed entrance whilst maintaining its historic appearance; and if any of the			Fees		
					contribution for public realm improvements is remaining it shall be spent on: (d) Buckle street -					
					pedestrian priority zone to provide an unhindered pedestrian route and environmental improvements such as resurfacing, lighting and signage to improve					
					permeability and way finding; providing always that if the contribution towards public realm improvements is					
					not required for these specified improvements it may be applied to other public realm improvements within					
					the area shown outlined in red on the plan attached at Schedule One labelled 'Public realm plan' (council to give notice to owner of projects)		New bus route with bus gate			
/13/0186/ 1 Public Realm imps in borough	jh £10,294.44	10, 294.44	£10,294.44		Add to Blackwall Way Project in immediate vicinity of	2017/2019	and 4 new bus stops and shelters.	Site survey, detailed,		£10,000.00
V13/0186/ 1 Public Realm imps in borough aul Julius Close euters)	JII 210,294.44	10, 234.44	210,234.44		the site 221377	2017/2010		design, consultation &		
								site supervisionWorks implementation& materials	Jun-17	
							Contribution to new cycle parking and improvements to landscaping along the route.	Project Management Fees		Image: 10,294.44 Image: 10,294.44 <td< td=""></td<>
/13/01861 1 Streetscene and built env impe	ps £25,092.00	£25,092.00	£25,092.00		Add to Blackwall Way Project in the immediate vicinity	2017/2018	landscaping along the route.	Site survey, detailed,		Image: Second
13/01861 1 Streetscene and built env impo Il Julius Close uters)					of the site 221377			design, consultation &site supervisionWorks implementation£25,092.00	Jun-17	
							Improved cycle route West	& materials Project Management		1 1
08/01666 Site As specified	£150,000	£171,524.66	£126,524.66		connectivity and Integration Financial Contribution for	2017/2018	ferry Rd/Narrow St/ Locksfield; Improved cycle	Fees Site survey, detailed, £10,000.00	Dec-17	Image: Selection of the se
98/01666 Site As specified orth Dock IOD as rail Stn			to be allocated to		the following purposes: £35,000 towards the Westferry road, Narrow Street and Locksfield Cycle		ferry Rd/Narrow St/ Locksfield; Improved cycle parking facilities; improved connection to Poplar High St for cyclists from North Dock	design, consultation & site supervision		
			project in this PID as		route improvement and cycle parking/cycle hire provision along this route to Canary Wharf and around			Works implementation £99,000.00 & materials	Dec-17	Image: Constraint of the state of
			described		the development; £70,000 towards the modification and improvements to the existing cycle by pass lane and cycle lane improvements on Poplar High St to		Replacement of cobbles or traffic calming		Sep-18	
					improve the link to the development from the North of Canary Wharf					
										£9,524.66 £8,000.00
12/00051 136- Wapping High	nt £85,488.00	£97,102.79	£97,102.79		Replacement of cobbles or traffic calming / closure	2018/2019		Site survey, detailed, £21,000.00 design, consultation &	Jun-18	Easily Easily<
								Site supervision Works implementation £71,102.79 & materials	Jun-18	
								Project Management £5,000.00	Jun-18	1 1
							Improved footways and lighting on Bow Common	Lef?		
2/02332 Public Realm imps in borough old Estate,	jh £52,284.00	£52,284.00	£52,284.00		Bow common Lane public realm improvements	2018/2019	Lane	Site survey, detailed, design, consultation &£4,000.00	Jun-19	£5,000.00
2/02332 Public Realm imps in borough old Estate, Common St Pauls & Burdett - phase8								site supervision		£4,000.00
& Burdett - phase8								Works implementation £40,284.00 & materials	Sep-19	1 1 1 1 1 1 1 1 1 1 1 1 1 1 1 1 1 1 1
I							on street avala parking in th	Project Management £8,000.00 Fees	Sep-19	
							on street cycle parking in the vicinity of the site and public realm enhancement			£8,000.00
		, I	£66,567.43	Works	towards highway improvements: an investigation of the			Site survey, detailed, £5,000.00 design, consultation &	Mar-18	
	£66,567.43	£66,567.43		complementing	viability of on street cycle parking in the vicinity of the					
	£66,567.43	£66,567.43		TfL A13 scheme	site and installation of public realm improvement works also with the vicinity of the land.	6		site supervision		£5,000.00
	£66,567.43	£66,567.43		TfL A13 scheme	site and installation of public realm improvement works	5		site supervisionWorks implementation& materials	Mar-19	
/10/01481 60 mmercial Rd	£66,567.43	£66,567.43		TfL A13 scheme	site and installation of public realm improvement works	5		Works implementation & materials£51,567.43Project Management£10,000.00	Mar-19 Mar-19 Mar-19	Image: Second

Appendix A -Cycle and Pedestrian Project Programme of Works Spreadsheet

oplications & te Address Purpose of Funding	Amount Secured	Amount to	mountAmount tobebe allocatedProject Name /eceiveto projectProject Manager	Comments / Additional Supporting Information Completion		Baseline Spend Milestone	Delivery 2014/2015	2015/16 2016/2017 Q2 Q3 Q4 Q1 Q2 Q3	2017/2018 Q4 Q1 Q2	Q3 Q4	2018 Q1	8/2019 2019/2020 Q2 Q3 Q4 Q1 Q2
10/01481 60 Ass specified		£110,945.71	£110,945.71 Works	towards the pedestrian improvement works: including 2019/2020		Site survey, detailed, £17,000.00	Mar-18					
ercial Rd				but not limited to the provision of dropped kerbs and tactile paving in the vicinity of the development, the		design, consultation & site supervision				£17,000.00		
				funding of a study and the carrying out of any		site supervisionWorks implementation£76,945.71	Jun-19					
				identified pedestrian improvement works to the commercial road/alie street junction and a new		& materials						£16,945.71 £60,000.00
				crossing facility on commercial road at its junction with	Lighting improvements in	Project Management £17,000.00	Jun-19					
				back church lane.	Leman St area	Fees						
												£17,000.00
/03693 15- Streetscene and public realm in	imps£12,676.00	£12,676.00	£12,676.00	Lighting improvements in Leman St area 2019/2020		Site survey, detailed,						
eman St						design, consultation &						
						site supervision						
						Works implementation £12,676.00	Jun-19					
						& materials						£12,676.00
					traffic calming and	Project Management						
					Pedestrian Crossing in Viole Rd as part of the Chrisp St							
					corridor improvement							
					scheme							
/02494 100traffic calming and PedestrianRoadCrossing	£30,000.00	£31,446.22	£31,446.22	traffic calming and Pedestrian Crossing in Violet Rd 2018/2019		Site survey, detailed, design, consultation &						
						site supervision						
						Works implementation £28,446.22 & materials	Jun-18					
					Troffic colming to improve	Droiget Management 62,000,00					£28,446.22	
					the pedestrian environment	Project Management £3,000.00 Fees	Jun-18					
					on St Pauls Way (as a new	1					£3,000.00	
5/02045 Pedestrian Crossing Burdett Road	£10,000.00	£10,000.00	£10,000.00	Pedestrian Crossing St Pauls Way 2017/2018		Site survey, detailed, £1,000.00	Jun-17					
						site supervision						
									£1,000.00			
						Works implementation £8,000.00 & materials	Sep-17		£8,000.00			
					Cycle parking, improved cycle and pedestrian	Project Management £1,000.00 Fees	Sep-17		£1,000.00			
/02220 Sustainable transport	£48,000.00	£48,685.02	£48,685.02	Sustainable transport and Smarter travel 2017/2018		Site survey, detailed, £5,000.00	Dec-17		£	,000.00		
n Fruit and						design, consultation &						
						site supervisionWorks implementation£38,685.02	Mar-18					
						& materials				£38,685.02		
					Cycle Route infrastructure	Project Management £5,000.00	Mar-18					
					improvements - potentially	Fees						
					new contraflow routes in one way streets and cycle	C-						
					permeability improvements							
					allowing access through roa closures.							
/01223 100 Cycle Route	£49,500.00	£49,885.14	£49,885.14	Cycle Route infrastructure improvements to improve 2019/2020		Site survey, detailed,				£5,000.00		
/01223 100 Cycle Route chapel Road	~~0,000.00			local connections to, from and between Cycle Superhighways 2 and 3.		design, consultation &						
				Superhighways 2 and 3.		site supervisionWorks implementation£49,885.14	Mar-18					
						& materials						
						Project Management				£49,885.14		
										I		